MINUTES

DESIGN ADVISORY COMMITTEE

16 JULY 2015

APPROVED FOR RELEASE

GARY STEVENSON PSM CHIEF EXECUTIVE OFFICER



MINUTES

DESIGN ADVISORY COMMITTEE

16 JULY 2015

THESE MINUTES ARE HEREBY CERTIFIED AS CONFIRMED

PRESIDING MEMBER'S

SIGNATURE

MATE. 6 AUG

DESIGN ADVISORY COMMITTEE INDEX

Item	Description	Page
DA77/15	DECLARATION OF OPENING	1
DA78/15	APOLOGIES AND MEMBERS ON LEAVE OF ABSENCE	1
DA79/15	CONFIRMATION OF MINUTES	2
DA80/15	CORRESPONDENCE	2
DA81/15	DISCLOSURE OF MEMBERS' INTERESTS	2
DA82/15	517-533 (LOTS 73, 74 AND 75) HAY STREET, PERTH – PROPOSED HOTEL REFURBISHMENT	3
DA83/15	36 (LOT 18) ST GEORGES TERRACE AND 10-14 (LOTS 19 AND 50) PIER STREET, PERTH – REVISED PLANS FOR PROPOSED 41-LEVEL MIXED-USE DEVELOPMENT INCLUDING 280 APARTMENTS, TWO RETAIL AND ONE DINING TENANCIES, 240 CAR PARKING BAYS AND CONSERVATION OF THE ST ANDREWS CHURCH - BONUS PLOT RATIO	7
DA84/15	MOTIONS OF WHICH PREVIOUS NOTICE HAS BEEN GIVEN	16
DA85/15	GENERAL BUSINESS	16
DA86/15	ITEMS FOR CONSIDERATION AT A FUTURE MEETING	17
DA87/15	CLOSE OF MEETING	17

Minutes of the meeting of the City of Perth **Design Advisory Committee** held in Committee Room 1, Ninth Floor, Council House, 27 St Georges Terrace, Perth on **Thursday, 16 July 2015**.

-1-

MEMBERS IN ATTENDANCE

Mr Ciemitis - Presiding Member

Mr Mackay Mr Kerr Mr Warn Mr Mileham

OBSERVERS

Mr Smith (Deputy Member)

OFFICERS

Mr Stevenson - Chief Executive Officer
Ms Smart - Governance Coordinator

Mr Gericke - Acting Manager Development Approvals

Mr Colalillo - Senior Planning Officer

Mr Family - 3D Model Officer

GUESTS AND DEPUTATIONS

Mr Christou - Christou Design Group

Mr Caddy - TPG Town Planning, Urban Design and Heritage

Mr Mulani - Cascadale Holdings Pty Ltd
Mr Mulani - Cascadale Holdings Pty Ltd
Mr White - Cox Howlett and Bailey Wood

Mr Lees - TPG Town Planning, Urban Design and Heritage

DA77/15 DECLARATION OF OPENING

4.08pm The Presiding Member declared the meeting open.

DA78/15 APOLOGIES AND MEMBERS ON LEAVE OF ABSENCE

Mr Sharp (apology) Mr Karotkin (apology)

DA79/15 CONFIRMATION OF MINUTES

Moved by Mr McKay, seconded by Mr Warn

That the minutes of the meeting of the Design Advisory Committee held on 25 June 2015, be confirmed as a true and correct record.

The motion was put and carried

The votes were recorded as follows:

For: Mr Ciemitis, Mr Mackay, Mr Kerr, Mr Warn and Mr Mileham

Against: Nil

DA80/15 CORRESPONDENCE

Nil

DA81/15 DISCLOSURE OF MEMBERS' INTERESTS

Nil

DEPUTATION: Agenda Item 1, DA82/15 – 517-533 (Lots 73, 74 And 75) Hay

Street, Perth – Proposed Hotel Refurbishment.

The Presiding Member approved a Deputation from Mr Christou from Christou Design Group and Mr Caddy from TPG Town Planning, Urban Design and Heritage (TRIM reference

114555/15).

4.12pm Mr Christou commenced the deputation and provided an

introduction to the application. Mr Christou then provided an overview of the proposed development application and the architectural structure. Mr Christou and Mr Caddy then

answered questions from the Design Advisory Committee.

4.30pm The deputation concluded.

DEPUTATION: Agenda Item 2, DA83/15 – 36 (Lot 18) St Georges Terrace and

10-14 (Lots 19 and 50) Pier Street, Perth – Revised Plans for Proposed 41-Level Mixed-Use Development Including 280 Apartments, Two Retail and One Dining Tenancies, 240 Car

Parking Bays and Conservation of the St Andrews Church - Bonus Plot Ratio.

The Presiding Member approved a Deputation from Mr White and Mr Lees (TRIM reference 123312/15).

4.32pm Mr Lees commenced the deputation and provided an overview

of the proposed development application and the architectural structure. Mr White and Mr Lees then answered questions from

the Design Advisory Committee.

4.38pm The deputation concluded.

DA82/15 517-533 (LOTS 73, 74 AND 75) HAY STREET, PERTH – PROPOSED HOTEL REFURBISHMENT

BACKGROUND:

SUBURB/LOCATION: 517-533 (Lots 73, 74 and 75) Hay Street, Perth

FILE REFERENCE: 2015/5191

REPORTING UNIT: Development Approvals
RESPONSIBLE DIRECTORATE: Planning and Development

DATE: 8 July 2015

MAP / SCHEDULE: Schedule 1 - Map and coloured perspectives for

517-533 Hay Street, Perth

3D MODEL PRESENTATION: A 3D Model for this application will be available at

the Committee meeting.

LANDOWNER: Cascadale Holdings Pty Ltd, City of Perth

APPLICANT: Christou Design Group Pty Ltd ZONING: (MRS Zone) Central City Area

(City Planning Scheme Precinct) Civic (P7) (City Planning Scheme Use Area) City Centre

APPROXIMATE COST: \$7.5 million

SITE HISTORY:

The site has a total area of 3,372m² and is located on the south eastern corner of the intersection of Hay and Pier Streets. The site currently contains the Kings Perth Hotel which was constructed in 1967. The proponent currently has a lease with the City of Perth to use a portion of the colonnade lot (at footpath level) for alfresco dining purposes. The rear of the site currently contains a public car park operated by Wilson Parking.

DETAILS:

The applicant advises that the rebranding of the existing hotel from the Kings Perth hotel to a Rydges Hotel will involve a significant upgrade and refurbishment of the existing facilities which is the subject of this development application.

The key elements of the proposed refurbishment which require planning consideration are as follows:

Level	Proposed alterations and additions	
Basement Level	 Decommission the former function room, kitchen and toilet area Install new fire pump and water tanks Upgrade finishes to the function room, pre-function area and amenities Convert existing meeting rooms to pre-function and back-of-house rooms Install new goods lift Upgrade existing kitchen to service the function room and main dining area on ground floor Utilise the existing decommissioned chancery bar and restaurant avery as temporary restaurant areas to service guests (during the construction phase) 	
Ground Floor Level	 Decommission current café / dining area Re-grade new dining area at the same level as Hay Street colonnade Install new kitchen to service the dining area. Install lounge bar Upgrade reception area Install new public facilities/ablutions Upgrade existing administration area Upgrade all finishes to floors, walls, ceilings and services Install ramps and/or steps to facilitate floor level changes Install new frontage to entire ground floor level Colonnade Upgrade paving Upgrade soffits to colonnade walkway Upgrade café/dining screening, sun shading and landscaping (hanging planters) Upgrade driveway paving to the car park and access way and upgrade finish to underside of slab (timber slats). 	
First to Third Floor Levels	 Create new light well and convert existing standard car parking bays to small car parking bays Install new escape stairwell Modify existing office areas to create 19 new hotel rooms on each level 	

Level	Proposed alterations and additions
Fourth Floor Level	 Create light well and convert existing standard car parking bays to small car parking bays Install new escape stairwell Modify existing kitchen and sitting rooms to create seven new hotel rooms and a gymnasium Upgrade existing hotel rooms
Fifth to Seventh Floor Levels	 Install new escape stairwell from level five to level four Upgrade all existing hotel rooms
Eighth and Ninth Floor Levels	 Enclose existing balconies to form part of upgraded hotel rooms. Upgrade all existing hotel rooms Remove existing pool and replace with two new hotel rooms
Roof Level	 Convert former manager's residence to a store room Add new metal deck roof cover. Remove existing pool

The applicant advises that separate applications will be lodged in the future relating to new signage and the external refurbishment of the existing facades.

COMPLIANCE WITH PLANNING SCHEME:

Land Use

The site is located within the 'City Centre' use area of the Civic Precinct (P7) under City Planning Scheme No. 2 (CPS2). 'Special Residential' which includes hotel is a Preferred/Prohibited (P/X) Use within the precinct noting that it is only prohibited where it fronts the street at pedestrian level unless it provides pedestrian interest and activity. The Civic Precinct will maintain its present functions as the focal point of the city's open space and parkland system, an area of heritage interest and the principal centre for civic and judicial activities. Residential and visitor accommodation is also encouraged within the northern and eastern portions of the Precinct.

It is considered that the proposed development satisfies the Statement of Intent for the Civic Precinct and would contribute to the convenient facilities available to the workforce and pedestrians in the immediate locality and also maintain the provision of hotel accommodation. The increased presence of retail, café and dining functions at the ground level as part of the redevelopment is considered to address the CPS2 requirement for pedestrian interest and activity to be accommodated where hotel development fronts the street.

Development Requirements

The proposed development does not change the building envelope in terms of height and setbacks and does not change the car parking or servicing provisions. Although the application seeks to increase the number of hotel rooms from 115 to 177, the applicant advises that the plot ratio floor area of the existing development is currently 22,697m² and that this area is being marginally reduced via the proposed changes to 22,508m². Therefore the development standards are not relevant for further consideration.

In terms of other requirements within the Civic Precinct, the restoration and maintenance of buildings, groups of buildings and other objects which have substantial historical or other significance is encouraged. New buildings must be designed to be in close harmony with the style and character of the surrounding buildings. A continuous, safe, attractive and clearly identified network of pedestrian paths, spaces and facilities are to be provided throughout the Precinct.

Conclusion

The Design Advisory Committee was requested to comment on the design for the proposed redevelopment of the existing hotel at 517-533 (Lots 73, 74 and 75) Hay Street, Perth and provides advice on the general design and aesthetic quality of the development with particular attention to the refurbished ground level frontage and colonnade area.

A verbal presentation was given to the Design Advisory Committee in regard to this application.

Moved by Mr Mackay, seconded by Mr Kerr

That the Design Advisory Committee, having considered the design for the proposed redevelopment of the existing hotel at 517-533 (Lots 73, 74 and 75) Hay Street, Perth supports the development in principle however requests that:

- 1. the design of the awning be reconsidered and details provided in regard to rainwater runoff and treatment, the provision of adequate public shelter and avoidance of any obstruction noting a minimum clearance height of 2.75 metres above the footpath being maintained;
- 2. the design of the light well be reconsidered as there are concerns in regard to the width of the light well and the resulting access to natural light to the hotel rooms below and the maintenance issues associated with and effectiveness of the proposed landscaping as a screen between the public car park and the hotel rooms;

(Cont'd)

- 3. details of the design and finishes to the western elevation of the car park which will be visible from Pier Street via the Right-of-Way access be provided in consultation with the City noting that the plans indicate details to the south western elevation of the hotel building are inconsistent with the existing building;
- 4. the roof of the building being considered for active use in consultation with the City;
- 5. the design of the alfresco dining area proposed on the colonnade Lot being rationalised providing sufficient space for pedestrians including the disabled using the colonnade as footpath between the building and the alfresco seating and planters, in consultation with the City, noting that this will not be considered as part of the development application but will be subject to an alfresco dining licence application and lease with the City.

The motion was put and carried

The votes were recorded as follows:

For: Mr Ciemitis, Mr Mackay, Mr Kerr, Mr Warn and Mr Mileham

Against: Nil

DA83/15

36 (LOT 18) ST GEORGES TERRACE AND 10-14 (LOTS 19 AND 50) PIER STREET, PERTH – REVISED PLANS FOR PROPOSED 41-LEVEL MIXED-USE DEVELOPMENT INCLUDING 280 APARTMENTS, TWO RETAIL AND ONE DINING TENANCIES, 240 CAR PARKING BAYS AND CONSERVATION OF THE ST ANDREWS CHURCH - BONUS PLOT RATIO

BACKGROUND:

SUBURB/LOCATION: 36 St Georges Terrace and 10-14 Pier Street,

Perth

FILE REFERENCE: 2015/5201

REPORTING UNIT: Development Approvals
RESPONSIBLE DIRECTORATE: Planning and Development

DATE: 8 July 2015

MAP / SCHEDULE: Schedule 2 - Map and colour perspectives for 36

St Georges Terrace and 10-14 Pier Street, Perth

3D MODEL PRESENTATION: A 3D Model for this application will be available at

the Committee meeting.

LANDOWNER: Uniting Church in Australia Property Trust of WA APPLICANT: TPG Town Planning, Urban Design and Heritage

ZONING: (MRS Zone) Central City Area Zone

(City Planning Scheme Precinct) Civic (P7) (City Planning Scheme Use Area) City Centre

APPROXIMATE COST: \$88 million and \$2 million for the modifications

SITE HISTORY:

The application site comprises of three separate lots located on the corner of St Georges Terrace and Pier Street with a total site area of 2,598m². An application has been lodged with the Western Australian Planning Commission to amalgamate the three lots into one lot on one Certificate of Title.

An application for a 22-level office building on the site was approved by the City of Perth Local Development Assessment Panel (LDAP) at its meeting held on 5 September 2013 proposing the demolition of the existing commercial buildings and the retention of St Andrews Church, and included four basement levels providing 54 tenant car parking bays and end-of-trip facilities; a ground floor comprising a large lobby area; a mezzanine level comprising office and staff amenities and seventeen office levels above. This development was approved with a plot ratio of 5.8: 1.0, including 16.7% bonus plot ratio and with an overall building height of 87.5 metres.

A new application was thereafter submitted proposing to construct a 41-level mixed-use development including 280 residential dwellings, retail and dining tenancies and 240 residential car parking bays at the subject site. The application included the demolition of the existing four storey Westminster House building located at 10-12 (Lot 19) Pier Street and the two storey McNess Memorial Hall building located at 36 St Georges Terrace (Lot 18). The application also proposed the retention and restoration of the St Andrew's Uniting Church. On the basis of the proposed residential development and the conservation works to the heritage building a 31% bonus plot ratio was sought.

At its meeting held on 23 October 2014, the City of Perth's Design Advisory Committee (DAC), confirmed that the proposal satisfied the City's Bonus Plot Ratio Policy 4.6.1 and Residential Design Policy 4.1 to enable the awarding of 20% bonus plot ratio for the provision of a residential use, and 11% bonus plot ratio for the conservation of the St Andrew's Church and associated landscaping works providing public accessibility and integrating the heritage building into the surrounding development. The DAC also supported the proposed height variation, the relatively minor setback variations to Pier Street and the eastern side setbacks and generally was supportive of the proposed development on the basis of the conservation and redevelopment of the St Andrew's Church being and integral part thereof.

In response to design comments made by the DAC, minor design modifications were made to the entrance resulting in a more permeable pedestrian environment at the entry to the building with the entry podium is now accessed by stairs which wrap around the corner, from Pier Street to the plaza at the rear of the church building. Stepped awnings were provided to Pier Street, to match the existing fall of the street providing for greater pedestrian protection. Screening and lighting proposals have been incorporated addressing the concerns regarding light spill and car parking visibility as backdrop to the Church and the internal layout of some apartments have been modified addressing general concerns raised.

The modifications to the design were supported and the application including a plot ratio bonus of 31% was granted conditional approval by the Perth DAP at its meeting held on 11 December 2014.

DETAILS:

The previously approved development comprises a 41-level mixed-use development including 280 residential dwellings, retail and dining tenancies and 240 residential car parking bays. The application also proposes the retention and restoration of the St Andrew's Uniting Church building which is listed on the State Register of Places of Heritage Significance and on the City of Perth's Register of Places of Cultural Heritage Significance under City Planning Scheme No. 2.

Details of the approved development are:

79 car parking bays including 10 bays on car stackers in
, , , , , , , , , , , , , , , , , , , ,
basement level 4; 10 motorcycle bays; 56 residential stores
and the lift core and stairs.
Two retail tenancies or 75m² and 34m²; one dining tenancy of
287m ² ; a bin store of 52m ² ; the residential lobby and the lift
core and stairs.
17 car parking bays; 2 motorcycle bays; lift core and stairs;
building services and 11 residential store rooms.
Two two-bedroom dwellings (between 66-86m²); 17 car
parking bays; 2 motorcycle bays; 11 residential stores and
the lift core and stairs on each level.
17 car parking bays; 2 motorcycle bays; 23 residential stores
and the lift core and stairs.
25 residential stores and the lift core and stairs.
Four one-bedroom (between 48-56m ²) and seven two-
bedroom dwellings (between 66-86m²); and the lift core and
stairs.
One penthouse (123m²) and lower level of second
' '
penthouse, communal facilities including pool, deck area,
gymnasium and change rooms, and the lift core and stairs.
One penthouse (242m²) upper level, store mechanical plant,
and lift motor room and stair.

The proposed amendments to the approved development are minor in nature, primarily internal and is not considered to materially change the approved

development however relates to an increase in plot ratio floor area, resulting from internal redesign to a number of the residential apartment layouts adding 917m² plot ratio floor area to the 280 apartments, or an average of less than 3.5m² being added to each apartment. The bonus plot ratio now sought, therefore, increases from 31% to the proposed 38.6% bonus plot ratio. The minor amendments are as follows (with reference to the revised drawing numbers):

- DWG 9: Decrease In number of car parking bays, and increase to stores to basement levels 3 and 4:
- DWG 10: Decrease in number of car parking bays, and increase to stores to basement level 2;
- DWG 11-1: Relocation of the Comms room to basement level 1 allowing the addition of a letterbox alcove to the ground level;
- DWG 12, Expressed structural columns on the south elevation increased in size;
- DWG 13: Stair Pressurization Relief Fan Room North wall moved 900mm towards the northern boundary (6.1m setback approved. 5.2m setback proposed):
- DWG 14: Apartment 02 North wall moved 900mm towards the northern boundary (6.1m setback approved. 5.2m setback proposed);
- DWG 15: West Lift Core terminates on Level 7 (not level 8 as approved). North wall to building moved 900mm away from the boundary (4.1m setback approved, 5.0m setback proposed) to create recessed transition between the podium and tower volumes. Stores along the North wall have been deleted and redistributed throughout Level 9;
- DWG 16: North wall moved 900mm towards the northern boundary (6.1m setback approved, 5.2m setback proposed), Stores reconfigured;
- DWG 17-1: Structural columns have been rationalized and bathrooms changed in size resulting in changes to plot ratio of apartments;
- DWG 18: Penthouse Suite 2 has been redesigned within the approved building envelope and is now over 2 levels;
- DWG 19: Addition of second level to Penthouse Suite 2;
- DWG 22, Façade glazing development and refinement. No change to approved building height;
- DWG 24: Façade glazing development and refinement. Building perimeter 'wrap' now extends for full length of building to provide a more consistent aesthetic on all 4 elevations. Lower level podium glazing refined;
- DWG 25: Façade glazing development and refinement. Building perimeter 'wrap' now extends for full length of building to provide a more consistent aesthetic on all 4 elevations. Lower level podium glazing refined;
- DWG 26: North façade mirrors the expression of the south façade in relation to being defined by the building 'wrap' consistent with the rest of the façade treatment;
- DWG 27: Amended to reflect Penthouse Suite 2 now being proposed over 2 levels.

COMPLIANCE WITH PLANNING SCHEME:

Land Use

The subject site is located in the City Centre use area of the Civic Precinct (P7) under City Planning Scheme No. 2. The Civic Precinct will maintain its present functions as the focal point of the city's open space and parkland system, an area of heritage interest and principal centre for civic and judicial activities. Office development will be permitted and residential and visitor accommodation is also encouraged within the northern and eastern portions of the Precinct. Further development of this Precinct is to fully acknowledge and enhance its links between Perth Water, the foreshore and the city centre thereby promoting the Precinct as one of central Perth's major assets.

The restoration and maintenance of buildings, groups of buildings and other objects which have substantial historical or other significance will be encouraged. New buildings must be designed to be in close harmony with the style and character of the surrounding buildings.

A 'Residential' use is a contemplated/prohibited ('C/X(3)') use in the City Centre use area of the Civic Precinct (P7). The use is prohibited where it fronts the street at pedestrian level. The subject site is located within the northern part of the Precinct and the residential use is proposed on the levels above ground/pedestrian level and therefore is considered to be consistent with the general intent of the Civic Precinct. The proposed 'Retail (General)' and 'Dining' uses are preferred/contemplated ('P/C(1)') uses in the City Centre use area of the Civic Precinct (P7) with the uses being contemplated where properties front St Georges Terrace which is not relevant in this instance.

Development Requirements

The amended proposal's compliance with the relevant City Planning Scheme No. 2 development requirements is summarised below:-

Development Standard	Proposed	Required / Permitted
Maximum Plot Ratio:	6.93:1 (18,000m ²	Base Plot Ratio 5:1
	including	(12,990m²)
	20%(2,598m²)	Maximum Bonus Plot
	Residential Bonus	Ratio (50% max) with
	and 18.6%(2,412m²)	Residential (20% max)
	Heritage Bonus	Heritage (20% max)
Building Height:		
-St Georges Terrace	Existing St Andrews Church setback 7 metres with new building setback 34 metres and maximum	Maximum street building height of 21 metres setback nil metres with a 5 metre setback from 21 metres up to a height of

Development Standard	Proposed	Required / Permitted
	building height of 121 metres	65 metres and then a 10 metre setback with 100 metre maximum building height limit
-Pier Street	Setback nil metres up to 14 metres, and nil metre setback continuing up to 37 metres and then varying setbacks between 1.2 metres to 2.4 metres and maximum building height of 121 metres	Maximum street building height of 14 metres setback nil metres with a 5 metre setback from 14 metres up to a height of 65 metres and then a 10 metre setback with 100 metre maximum building height limit
Side Setbacks:		
North:	Setback between 4.1 metres and 6.1 metres up to 14 metres in height, openings setback 4.05 metres and 6.1 metres between 14 metres and 65 metres in height, openings and no openings setback 4.05 metres above 65	Nil (no openings) or 4 metres (with openings) up to 14 metres in height, 3 metres (no openings) and 4 metres (with openings) up to 65 metres in height, 6 metres (no openings) and 8 metres (with openings) over 65 metres in height
East:	Setback between 4.1 metres and 6.1 metres up to 14 metres in height, no openings and openings setback 3.6 metres from 14 metres upwards to the upper levels	Nil (no openings) or 4 metres (with openings) up to 14 metres in height, 3 metres (no openings) and 4 metres (with openings) up to 65 metres in height, 6 metres (no openings) and 8 metres (with openings) over 65 metres in height
Car Parking:		
Residential	220 provided but 240 proposed as maximum	Nil bays (minimum) 420 bays (maximum)

Development Standard	Proposed	Required / Permitted
Bicycle Parking:		
Residential	Nil Bicycle bays and 102 residential stores of 5m ²	93 bicycle bays (minimum) or residential stores with minimum size of 5m ²

Bonus Plot Ratio:

Under City Planning Scheme No. 2, developments proposing additional plot ratio above that specified on the Plot Ratio Plan must incorporate one or more of the eligible bonus plot ratio categories identified within Clause 28 of the City Planning Scheme No. 2 and detailed within the Bonus Plot Ratio Policy. These bonus categories are:

- Public Facilities and Heritage: Maximum 20% bonus (includes public spaces, pedestrian links, conservation of heritage places and provision of specific facilities on private land).
- Residential Use: Maximum 20% bonus.
- Special Residential Use: Maximum 40% bonus (20% for special residential use or 40% for high quality hotel use).

The proposed development has a plot ratio of 6.93:1 which represents a bonus plot ratio of 38.6% or an additional 5,010m² of plot ratio floor space.

The 38.6% bonus consists of an 18.6% bonus being sought for the retention and restoration of the St Andrew's Uniting Church building which is listed on the State Register of Heritage Places and on the City's Register of Places of Cultural Heritage Significance under City Planning Scheme No. 2 (Schedule 8) and a 20% bonus being sought for the development incorporating a residential use as it is located within the area indicated on the Residential Bonus Plot Ratio Plan contained within CPS2.

This is based on the application complying with the requirements specified under clause 28 of the City Planning Scheme No. 2 and the City's Bonus Plot Ratio Policy 4.6.1.

The applicant advises that as a result of improvements and detail design and development the floor areas of a number of apartments were able to be increased within basically the same building envelope as approved noting that the number of apartments has remained unchanged. The applicant notes that although the current plans still indicate a plot ratio floor area below that applied for, the flexibility is required to allow for a potentially minor increase in plot ratio floor area up to 18,000m².

Heritage Bonus

The applicant acknowledges that this represents an increase in the heritage bonus from the approved 11 to 18.6%. The applicant justifies the increase in plot ratio bonus now sought as follows:

"The amount of bonus previously sought (11 %) was determined by the amount of plot ratio floor area proposed by the development, rather than the application simply seeking the full 20% bonus without proper regard for how this floor area was to be developed within the scheme. This is evidenced by the fact that this amendment application retains the same number of residential apartments approved (280), and it is only as a result of the minor internal redesign to a number of the residential apartment layouts that the plot ratio has increased.

It is noted that City's Design Advisory Committee (DAC) supported the awarding of the 11 % heritage bonus, and was supportive of the proposed development on the basis of the conservation and redevelopment of the St Andrews Church being an integral part thereof, with all the conservation works being fully implemented in accordance with the Conservation Plan and Heritage Agreement (as modified) prior to occupation of the residential tower.

These heritage outcomes will still be achieved by the development noting that they form conditions of the current approval that will remain.

That this increased quantum of bonus is justified is also evidenced by the previous office development scheme that was approved by the LDAP for the subject site, at its meeting of 5 September 2013, where a bonus of 16.7% was granted, and similar heritage-related conditions imposed. This previous scheme comprised similar conservation works to those proposed by the current approval.

Consistent with the current approval the proposal satisfies the performance guidelines of the City's Bonus Plot Ratio Policy (4.5.1) as follows:

- A conservation management plan has been prepared (and is also required via Condition 3);
- The place is to be retained and conserved in full and will continue in accordance with the conservation management plan;
- The new development will preserve the landmark and heritage value of the church:
- The place will be publically accessible, with pedestrian access provided around the church, which will continue to serve as an important cultural asset in the City of Perth.

Based on the above, the proposed heritage bonus of 18.6% is considered to be warranted."

Bonus Plot Ratio for Residential Use

Developments which incorporate a residential use may be awarded bonus plot ratio of up to 20% where it is located within the area indicated on the Residential Bonus Plot Ratio Plan contained within CPS2. Under the City's Bonus Plot Ratio Policy 4.6.2 a residential use must be designed in accordance with the provisions of the CPS2 Residential Design Policy 4.10 with positive outcomes in regard to the following elements:

- Streetscape interface and dwelling mix;
- Privacy and security;
- Noise;
- Open space;
- Efficient resource use and provision of daylight;
- Access and parking;
- Servicing.

The 20% Residential Bonus was supported previously by the DAC and was approved by the LDAP. The revised design maintains compliance with the policy requirements.

Conclusion

The Design Advisory Committee was requested to comment on the design and awarding of bonus plot ratio for a proposed 41-level residential development including 220 car parking bays and the conservation of the existing St Andrew's Uniting Church heritage building at 36 (Lot 18) St Georges Terrace and 10-14 (Lots 19 and 50) Pier Street, Perth and provide advice on:

- 1. compliance with the City's Bonus Plot Ratio Policy 4.6.1 and Residential Design Policy 4.10 for the awarding of 20% bonus plot ratio for the provision of a residential use and 18.6% bonus plot ratio for the Conservation St Andrews Church for a total bonus of 38.6%:
- 2. the proposed modifications to the approved development.

A verbal presentation was given to the Design Advisory Committee in regard to this application.

Moved by Mr Warn, seconded by Mr Mackay

That the Design Advisory Committee, having considered the design and awarding of bonus plot ratio for a proposed 41-level residential development including 280 apartments and 220 car parking bays and the conservation of the existing St Andrew's Uniting Church heritage building at 36 (Lot 18) St Georges Terrace and 10-14 (Lots 19 and 50) Pier Street, Perth, supports the awarding of 20% bonus plot ratio for the provision of a residential use and 18.6% bonus plot ratio for the conservation of the St Andrew's Church for a total bonus of 38.6% in accordance with the City's Bonus Plot Ratio Policy 4.5.1 and Residential Design Policy 4.9.

The motion was put and carried

The votes were recorded as follows:

For: Mr Ciemitis, Mr Mackay, Mr Kerr, Mr Warn and Mr Mileham

Against: Nil

DA84/15 MOTIONS OF WHICH PREVIOUS NOTICE HAS BEEN

GIVEN

Nil

DA85/15 GENERAL BUSINESS

Responses to General Business from a Previous Meeting

- 1. Mr Kerr requested that information regarding the Bio-Phylic Policy for the City (raised at meeting 27/03/14, updated 29/05/04, updated by City Architect 13/11/14) be considered as a report being provided back to the Design Advisory Committee at a future meeting.
- 2. The City Architect provided a brief overview of 'The DAC is in the Detail" Practitioner Forum Best Practice for Design Advisory Committees (raised 25/06/215). The Committee agreed that the Forum had been useful in raising the profile of Design Advisory Committees and recognising industry need for early intervention in the design process to achieve consistent results across Design Advisory Committees.

3. The Director Planning and Development advised that the City has published advice for applicants in regards to the quality standard of applications submitted to the Design Advisory Committee (raised 25/06/2015) and that there will be ongoing work on the design guidelines.

New General Business

Mr Kerr queried the current process in regards to presentation of deputations at the meeting and whether a brief introductory overview of each application by City of Perth staff members to prelude such deputations, could be resumed. The Committee agreed that a brief overview identifying key points on the applications would be beneficial and that the Presiding Member would assess the meeting format on the basis of the number of Agenda Items and deputation requests received.

DA86/15 ITEMS FOR CONSIDERATION AT A FUTURE MEETING

Outstanding Items:

DA87/15 CLOSE OF MEETING

5.35pm There being no further business the Presiding Member declared the meeting closed.

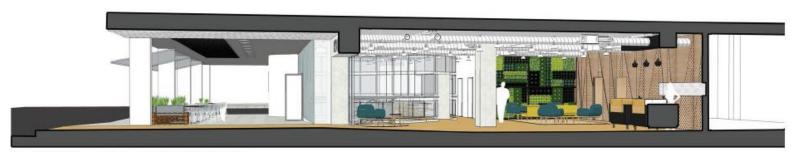
SCHEDULES FOR THE MINUTES OF THE DESIGN ADVISORY COMMITTEE MEETING HELD ON 16 JULY 2015



2015/5191; 517-533 (LOTS 73, 74 AND 75) HAY STREET, PERTH




DINING - INTERNAL AND COLONNADE



RECEPTION - CAFE AND COLONNADE



GROUND FLOOR - ELEVATION OF COLONNADE AND NEW PERFORATED AWNING

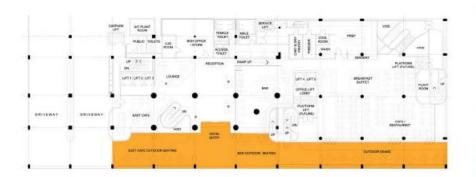


2015/5191; 517-533 (LOTS 73, 74 AND 75) HAY STREET, PERTH (PERSPECTIVE 1)











GROUND FLOOR STREET SCAPE - THE OUTDOOR FOOD AND BEVERAGE AREAS WITHIN COLONNADE



CHRISTOU

2015/5191; 517-533 (LOTS 73, 74 AND 75) HAY STREET, PERTH (PERSPECTIVE 2)









GROUND FLOOR CAFE - PLAN AND SPATIAL ARRANGEMENT



2015/5191; 517-533 (LOTS 73, 74 AND 75) HAY STREET, PERTH (PERSPECTIVE 3)









GROUND FLOOR RECEPTION - PLAN AND SPATIAL ARRANGEMENT



CHRISTOU

2015/5191; 517-533 (LOTS 73, 74 AND 75) HAY STREET, PERTH (PERSPECTIVE 4)









GROUND FLOOR LOBBY BAR - PLAN AND SPATIAL ARRANGEMENT



CHRISTOU

2015/5191; 517-533 (LOTS 73, 74 AND 75) HAY STREET, PERTH (PERSPECTIVE 5)









GROUND FLOOR RESTAURANT - PLAN AND SPATIAL ARRANGEMENT



CHRISTOU

2015/5191; 517-533 (LOTS 73, 74 AND 75) HAY STREET, PERTH (PERSPECTIVE 6)



15/5201; 36 (LOT 18) ST GEORGES TERRACE & 10-14 (LOTS 19 & 50) PIER STREET, PERTH



15/5201; 36 (LOT 18) ST GEORGES TERRACE & 10-14 (LOTS 19 & 50) PIER STREET, PERTH